

PLANNING AND ZONING COMMISSION (P&Z) PLAT REVIEW APPLICATION

ALL ITEMS ON THIS APPLICATION MUST BE COMPLETED.

Application Fee: \$750.00 + \$125 per sheet Per Fee Ordinance 2019-49

Fax No:

Applicant: EMH&T - Scott Mincks

Address/City/State/Zip: 5500 New Albany Road, Columbus, Ohio 43054

Email Address: smincks@emht.com

Phone No: ______ 614-775-4432 _____ Cell Phone No: _____ Fax No: ____

Property Owner: Pulte Homes of Ohio, LLC

Address/City/State/Zip: 475 Metro Place South, Suite 200, Dublin, Ohio 43017

Email Address: joseph.lamparyk@pultegroup.com

Phone No: 614-376-1512

Property Address: Steitz Road

Lot Number/Subdivision: The Smith Farm at Carpenter's Mill Section 4, Phase A

Cell Phone No:

Checklist:

□ Plat plan requirements set forth in Section <u>1109.10</u>.

Provide any other information that may be useful to the Planning and Zoning Commission or City Staff in the space below or attach additional pages.

□ Attach 5 plat plans containing all drawings, text, any other items, and application.

□ 1 digital copy (CD, USB, Email) of the complete application packet.

□ Attach the required fee - \$750 + \$125 per sheet.

Post a public notice sign at least (10) days prior to a public hearing or public meeting, pursuant to ordinance 1107.035

Public notice sign details found here.

(SEE OVER)

I agree to grant the City Staff, the Commission, Board or Council considering this application access to the property that is the subject of this application for the purposes of reviewing this application and posting public notice for this application.

Sign

Date: 7/23/21

Office Use	Office Use
	Type/Date:
	Base Fee:\$750.00
	Per Sheet:\$125.00X () =
Received	Total:
	Prepared by:
	Reviewed by:
	PAYOR:
	RECIEPT #

City of Powell · 47 Hall Street · Powell, Ohio 43065 · (614) 885-5380 · (614) 885-5339 fax · www.cityofpowell.us

THE SMITH FARM AT CARPENTER'S MILL **SECTION 4 PHASE A**

Situated in the State of Ohio, County of Delaware, City of Powell, and in Farm Lot 5 (11.299 acres) and Farm Lot 8 (3.638 acres), Quarter Township 2, Township 3, Range 19, United States Military Lands, containing 14.938 acres of land, more or less, said 14.938 being part of that tract of land conveyed to **PULTE HOMES OF OHIO LLC** by deed of record in Official Record 1627, Page 233, Recorder's Office, Delaware County, Ohio.

The undersigned, **PULTE HOMES OF OHIO LLC**, a Michigan limited liability company, by **MATTHEW J. CALLAHAN**, Division Vice President of Land Acquisition, owner of the land platted herein, duly authorized in the premises, does hereby certify that this plat correctly represents its "THE SMITH FARM AT CARPENTER'S MILL SECTION 4 PHASE A", a subdivision containing Lots numbered 0000 to 0000, both inclusive, does hereby accept this plat of same and dedicates to public use, as such, all of Scotts Way, Smiths Circle and Timothy Trail (2.404 acres of land, more or less) shown hereon and not heretofore dedicated.

Easements are hereby reserved, in, over, and under areas designated on this plat as Utility Easement, Drainage Easement, Sanitary Easement, and Sidewalk Easement. Easements designated as Utility Easement and Drainage Easement permit the construction, operation, and maintenance of all public and quasi-public utilities above, beneath, and on the surface of the ground and, where necessary, for the construction, operation, and maintenance of service connections to all adjacent lots and lands and for storm water drainage.

Easements designated as Sanitary Easement shall mean an exclusive sanitary easement over, through, under, within, upon, and across the area described on the plat, together with ingress and egress over reasonable routes across Grantor's tracts that adjoin the easement area when exercising the purposes of this easement, exclusively for construction, operation and maintenance of public and or private sanitary sewers, service connections, manholes, force mains, valves, and other sanitary appurtenances. Sanitary easements may be crossed by other utilities as expressed herein.

Within those areas of land designated Drainage Easement on this plat, an additional easement is hereby reserved for the purpose of constructing, operating, and maintaining major storm water drainage swales and/or other above ground storm water drainage facilities. No above grade structures, dams, or other obstructions to the flow of storm water runoff are permitted within Drainage Easement areas as delineated on this plat. Easement areas shown hereon outside of the platted area are within lands owned by the undersigned and easements are hereby reserved for the uses and purposes expressed herein.

Within those areas designated Sidewalk Easement on this plat, an additional easement is hereby reserved for the purpose of constructing and maintaining a sidewalk for use by the public.

All easements and Reserves that overlap or cover all or portions of a Sanitary Easement shall be subject to the provisions of the Sanitary Easement within the overlap or cover areas. Work to facilitate surface water drainage within the overlap or cover areas is not restricted; however, any proposed new storm sewer pipes, inlets, catch basins, structures, or other storm water appurtenances or infrastructure features subsequent to those which were permitted with the original sanitary sewer improvements shall only be permitted if approved by the governing stormwater authority and the Delaware County Sanitary Engineer.

No other utility lines, conduits, mains, valves, boxes, pedestals, transformers, or other utility appurtenances are permitted within any Sanitary Easement unless they are approved on the signed sanitary sewer plans, or otherwise approved in writing by the Delaware County Sanitary Engineer, except that the rights granted to Delco Water Company, its successors, and assigns to install, service and maintain residential water services, meter crocks and appurtenances as designated on this plat are not restricted.

Other utility crossings within the Sanitary Easement are only permitted as described herein, unless they are approved on the signed sanitary sewer plans or otherwise approved in writing by the Delaware County Sanitary Engineer. Right angle or near right angle utility crossings ("near right angle" is defined as an angle between eighty (80) degrees and one-hundred (100) degrees) over, across, or under the sanitary sewer line and over, across, under, or through this sanitary easement are not restricted, except that all utility crossings under the sanitary shall be subject to the review and approval of the Delaware County Sanitary Engineer.

No buildings, sheds, decks, pools, or other such structures, or the footers or foundations of any structures or features shall be constructed above or below ground within the limits of the Sanitary Easement unless said structure is approved in writing by the Delaware County Sanitary Engineer.

Any landscaping features, such as, but not limited to, trees, fences, signs, stackable retaining walls, etc., within the Sanitary Easement shall be reviewed for approval by the Delaware County Sanitary Engineer prior to installation.

When maintenance, repair or replacement of public sanitary sewers, manholes, force mains, valves and other public sanitary appurtenances causes the removal of any trees, plantings, landscaping, fence or any other feature located within the Sanitary Easement, with the exception of driveways and pedestrian pathways, the replacement and cost of said items shall be the responsibility of the owner of the underlying property or homeowner's association is applicable.

The addition or removal of any dirt, soil, fill, or other changes to the ground elevation above the sanitary sewer or force main and/or within the Sanitary Easement shall be subject to approval of the Delaware County Sanitary Engineer.

The Delaware County Sanitary Engineer reserves the right to require that all earthwork within the Sanitary Easement be graded to such a level that will, in his or her opinion, not jeopardize the structural integrity of, infringe upon, or limit the County's reasonable access to the sanitary sewer or force main.

A non-exclusive easement is hereby specifically granted unto Del-Co Water Company Inc., its successors and assigns, for the location of water lines, valves and appurtenances within the rights-of-way hereby dedicated and within areas designated hereon as Utility Easement or Drainage Easement that are located alongside the rights-of-way hereby dedicated. Also granted is the right of Del-Co Water Company Inc., to install service and maintain water meter crocks and appurtenances in said easement areas alongside said rights-of-way. The easement area shall be for the unobstructed use of Del-Co Water Company, Inc. Placement of fences, walls, pillars, trees, gardens, shrubberies, and other surface features is strictly prohibited.

In Witness Whereof, MATTHEW J. CALLAHAN, Division Vice President of Land Acquisition of **PULTE HOMES OF OHIO LLC**, has hereunto set his hand this day of , 2021.

Signed and Acknowledged In the presence of:

PULTE HOMES OF OHIO LLC

MATTHEW J. CALLAHAN, **Division Vice President of Land Acquisition**

State of Ohio

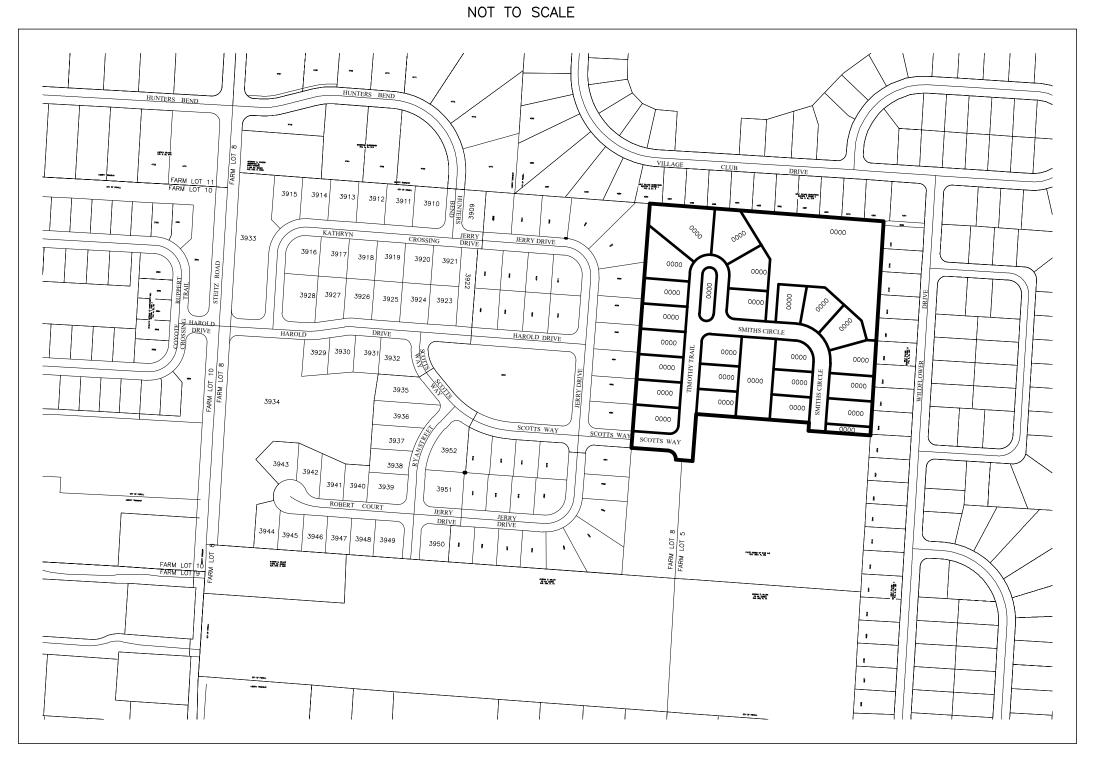
STATE OF OHIO COUNTY OF FRANKLIN ss:

Before me, a Notary Public in and for said State, personally appeared MATTHEW J. CALLAHAN, Division Vice President of Land Acquisition of PULTE HOMES OF OHIO LLC who acknowledged the signing of the foregoing instrument to be his voluntary act and deed and the voluntary act and deed of said PULTE HOMES OF OHIO LLC, for the uses and purposes expressed herein.

In Witness Thereof, I have hereunto set my hand and affixed my official seal this _____ day of_____, 2021.

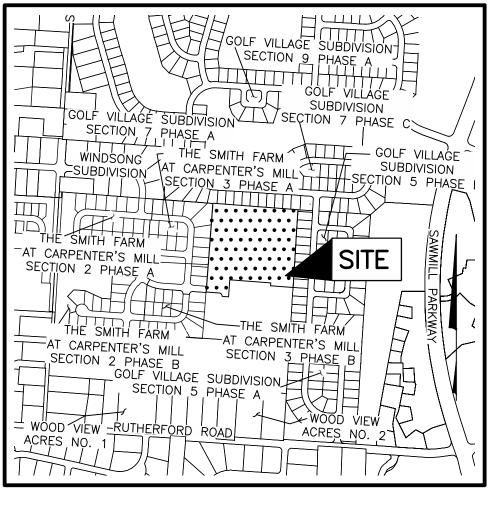
My commission expires _____

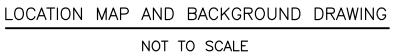
SUBDIVISION INDEX MAP



Approved this Day of		
2021.	Mayor,	City of Powell, Ohio
Approved this Day of 2021.	Delaware Coun	ty Sanitary Engineer
Approved this Day of 2021.	Deputy General	Manager, Del-Co Water Co. INC.
Approved this Day of 2021.	City Engineer,	City of Powell, Ohio
Approved this Day of 2021.	Zoning Admini	strator, City of Powell, Ohio
Approved and accepted this day of wherein all of Scotts Way, of land, more or less), shown dedicated hereon are ac Powell, Ohio. Street improvements within said dedic public use and or maintained unless and until const accepted as such by the City of Powell.	cated rights-of-way	v shall not be accepted for
In Witness Thereof I have Hereunto set my hand and affixed my seal this day of, 2021.	Clerk,	City of Powell, Ohio
Transferred this day of, 2021.	Auditor,	Delaware County, Ohio
Filed for record thisday of, 2021 atM. Fee \$	Recorder,	Delaware County, Ohio
File No		

Official Record _____, Pages _____





SURVEY DATA:

By

BASIS OF BEARINGS: The bearings shown on this plat are based on the Ohio State Plane Coordinate System, North Zone, NAD83 (2011). Said bearings originated from a field traverse which was tied (referenced) to said coordinate system by positional solutions derived by the National Geodetic Survey's Online Positioning Users Service software using GPS observations and observations of selected CORS base stations in the National Spatial Reference System. The bearing of North 03° 25' 36" East, assigned to a portion of the easterly right-of-way line of Steitz Road, is designated the basis of bearings for this plat.

SOURCE OF DATA: The sources of recorded survey data referenced in the plan and text of this plat are the records of the Delaware County, Ohio, Recorder.

IRON PINS: Iron pins, where indicated hereon, unless otherwise noted, are to be set and are iron pipes, thirteen sixteenths inch inside diameter, thirty inches long with a plastic plug placed in the top end bearing the initials EMHT INC.

PERMANENT MARKERS: Permanent markers, where indicated hereon, are to be one-inch diameter, thirty-inch long, solid iron pins, are to be set to monument the points indicated and are to be set with the top end flush with the surface of the ground and then capped with an aluminum cap stamped EMHT INC. Once installed, the top of the cap shall be marked (punched) to record the actual location of the point.

SURVEYED & PLATTED		
BY Evans, Mechwart, Hambleton & Tilton, Inc. Engineers • Surveyors • Planners • Scientists 5500 New Albany Road, Columbus, OH 43054 Phone: 614.775.4500 Toll Free: 888.775.3648 emht.com		
We do hereby certify that we have bove premises, prepared the attached p aid plat is correct. All dimensions are lecimal parts thereof.	lat, and that	
 D = Iron Pin (See Survey Data) MAG Nail to be set D = Permanent Marker (See Survey Data) 		
Professional Surveyor No. 7865	 Date	

NOTE "A": The purpose of this plat is to show certain property, rights of way, and easement boundaries as of the time of platting. At the request of zoning and planning authorities at the time of platting, this plat shows some of the limitations and requirements of the zoning code in effect on the date of filing this plat for reference only. The limitations and requirements may change from time to time and should be reviewed to determine the then current applicable use and development limitations of the zoning code as adopted by the government authority having jurisdiction. The then applicable zoning code shall have control over conflicting limitations and requirements that may be shown as on this plat. This note should not be construed as creating plat or subdivision restrictions, private use restrictions, covenants running with the land or title encumbrances of any nature, except to the extent specifically identified as such.

NOTE "B" - MINIMUM FRONT, SIDE AND REAR YARD **SETBACKS:**

Front:	25 feet
Side:	8 feet per side
Rear:	25 feet

Side yard setback may be reduced to 5 feet when a side load garage entry is included on homes in these sub-areas, provided that the minimum distance between buildings shall not be less than as established herein.

Decks and patios may encroach the rear yard setback, provided that no such structures shall be permitted to be located closer to the rear lot line than fifteen feet.

NOTE "C" - ACREAGE BREAKDOWN:

Total acreage:	14.938 Ac.
Acreage in rights-of-way:	2.404 Ac.
Acreage in Lots 0000 to 0000:	4.430 Ac.
Acreage in remaining lots:	8.104 Ac.


NOTE "D" - ACREAGE BREAKDOWN: The Smith Farm at Carpenter's Mill Section 4 Phase A is out of the following Delaware County Parcel Numbers:

31924001048000	3.680 Ac.
31924001046000	11.258 Ac.

NOTE "E": At the time of platting, electric, cable, and telephone service providers have not issued information required so that easement areas, in addition to those shown on this plat as deemed necessary by these providers for the installation and maintenance of all of their main line facilities, could conveniently be shown on this plat. Existing recorded easement information about The Smith Farm at Carpenter's Mill Section 4 Phase A or any part thereof can be acquired by a competent examination of the then current public records, including those in the Delaware County Recorder's Office.

NOTE "F" - LOTS 0000, 0000, 0000, 0000 and 0000: Lots 0000, 0000, 0000, 0000, 0000, as designated and delineated hereon, shall be owned and maintained by an association comprised of the owners of the fee simple titles to the lots in The Smith Farm at Carpenter's Mill subdivisions for the purpose of open space and stormwater facilities. The pedestrian pathway located within said Lots 0000 and 0000 shall be maintained by the City of Powell.

NOTE "G": No vehicular access to be in effect until such time as the public street right-of-way is extended and dedicated by plat or right-of-way deed or right-of-way easement.



GRAPHIC SCALE (in feet)

	CURVE TABLE				
CURVE NO.	DELTA	RADIUS	LENGTH	CHORD BEARING	CHORD DISTANCE
C1	180°00'00"	40.00'	125.66'	N 85°39'48" W	80.00'
C2	90°00'00"	100.00'	157.08'	N 40°39'48" W	141.42'
C3	89 ° 49'07"	30.00'	47.03'	N 49°14'45" E	42.36'
C4	34 ° 43'57"	70.00'	42.43'	S 21°42'11" W	41.79'
C5	55°31'01"	70.00'	67.83'	S 66°49'40" W	65.20'
C6	55°31'01"	70.00'	67.83'	N 57°39'18" W	65.20'
C7	34 ° 14'00"	70.00'	41.82'	N 12°46'48" W	41.20'
C8	90°00'00"	30.00'	47.12'	S 40°39'48" E	42.43'
C9	5 ° 29'04"	130.00'	12.44'	N 82°55'16" W	12.44'
C10	32•22'42"	130.00'	73.46'	N 63°59'23" W	72.49'
C11	32•22'42"	130.00'	73.46'	N 31°36'40" W	72.49'
C12	19°45'31"	130.00'	44.83'	N 05°32'34" W	44.61'

Legend
B.L. = Building Line D.E. = Drainage Easement S.E. = Sanitary Easement U.E. = Utility Easement S.W.E. = Sidewalk Easement
OOOO = Address
0000 = Lot Number

LINE TABLE			
LINE	BEARING	DISTANCE	
L1	S85°39'48"E	99.43'	
L2	S04°20'12"W	112.01'	
L3	S31°36'11"W	88.66'	

DRI

JERRY

Line Type Legend

Existing Property Line
Existing R/W Line
Existing R/W Centerline
Existing Easement Line
Subdivision Boundary Line
Lot Line
R/W Line
R/W Centerline
Easement Line

CURVE TABLE					
CURVE NO.	DELTA	RADIUS	LENGTH	CHORD BEARING	CHORD DISTANCE
C13	90°00'00"	70.00'	109.96'	N 40°39'48" W	98.99'
C14	90°00'00"	30.00'	47.12'	S 49°20'12" W	42.43'
C15	180°00'00"	25.50'	80.11'	S 85°39'48" E	51.00'
C16	180°00'00"	25.50'	80.11'	N 85°39'48" W	51.00'
C17	81•35'57"	67.00'	95.42'	N 53°32'13" E	87.56'
C19	43 • 45'37"	198.93'	151.93 '	N 22°57'34" E	148.27'
C20	36 • 52'05"	100.00'	64.35'	N 26°24'20" E	63.24'
C21	91•49'19"	58.00'	92.95'	N 50°14'52" E	83.32'
C22	14•15'32"	112.12'	27.90'	N 76°42'43" W	27.83'
C23	49 • 55'33"	194.69'	169.65'	S 54°27'37" W	164.33'
C24	61 ° 03'27"	58.00'	61.81'	S 62°07'54" W	58.92'
-					

